Cliff Walk Photo Documentary

November 2017

Under the Direction of the Cliff Walk Commission Newport, Rhode Island

Table of Contents

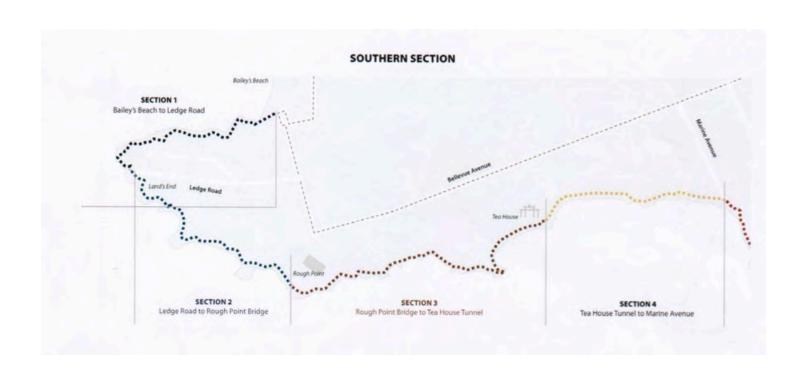
Introduction


Мар

Section 1: Bailey's Beach to Ledge Road	1
Section 2: Ledge Road to Rough Point Bridge	7
Section 3: Rough Point Bridge to Tea House Tunnel	. 13
Section 4: Tea House Tunnel to Marine Avenue	. 18
Section 5: Marine Avenue to Ruggles Avenue	. 21
Section 6: Ruggles Avenue to Forty Steps	. 24
Section 7: Forty Steps to Memorial Boulevard	. 31

Introduction

The following photographs were taken in November 2017 to document the physical condition of the Cliff Walk at this time. Each photo includes the exact photo location stated with GPS coordinates, and the time and date the photo was taken. A special thank you to Clean Ocean Access for sponsoring the project and Intern Sophie Podlich for photographing the Cliff Walk and organizing this photo documentary!









Section 1: Bailey's Beach to Ledge Road



Section 1: Bailey's Beach to Ledge Road




Section 1: Bailey's Beach to Ledge Road



Section 1: Bailey's Beach to Ledge Road



Section 1: Bailey's Beach to Ledge Road





E 90 120 SE 150 180 2

\$ 139°SE (T) ● 41°27′5″N, 71°18′43″W ±16.4ft ▲ 26ft



19

Section 1: Bailey's Beach to Ledge Road





Section 1: Bailey's Beach to Ledge Road

Section 2: Ledge Road to Rough Point Bridge



Section 2: Ledge Road to Rough Point Bridge



Section 2: Ledge Road to Rough Point Bridge



Section 2: Ledge Road to Rough Point Bridge



Section 2: Ledge Road to Rough Point Bridge




Section 2: Ledge Road to Rough Point Bridge



Section 2: Ledge Road to Rough Point Bridge

Section 3: Rough Point Bridge to Tea House Tunnel



Section 3: Rough Point Bridge to Tea House Tunnel






Section 3: Rough Point Bridge to Tea House Tunnel



Section 3: Rough Point Bridge to Tea House Tunnel








Section 3: Rough Point Bridge to Tea House Tunnel

Section 4: Tea House Tunnel to Marine Avenue



Section 4: Tea House Tunnel to Marine Avenue









Section 4: Tea House Tunnel to Marine Avenue






Section 5: Marine Avenue to Ruggles Avenue



Section 5: Marine Avenue to Ruggles Avenue









Section 5: Marine Avenue to Ruggles Avenue





Section 5: Marine Avenue to Ruggles Avenue

Section 6: Ruggles Avenue to Forty Steps



Section 6: Ruggles Avenue to Forty Steps





NW 330 NE 330 N

7



Section 6: Ruggles Avenue to Forty Steps







Section 6: Ruggles Avenue to Forty Steps



13

W
270
300
NV
330
0
330
0
319°NW (T) ● 41°28'23"N, 71°17'51"W ±16.4ft ▲ 46ft

15



NE 3300 NW 3390 NE 300 NE 300

Section 6: Ruggles Avenue to Forty Steps





W 270 300 NW (T) ● 41°28′25″N, 71°17′51″W ±16.4ft ▲ 41ft ■ 08 Nov 2017, 12.44

19



Section 6: Ruggles Avenue to Forty Steps










Section 6: Ruggles Avenue to Forty Steps









Section 6: Ruggles Avenue to Forty Steps

Section 7: Forty Steps to Memorial Boulevard



Section 7: Forty Steps to Memorial Boulevard



Section 7: Forty Steps to Memorial Boulevard



Section 7: Forty Steps to Memorial Boulevard







Section 7: Forty Steps to Memorial Boulevard





NW 330 NE 60

353°N (T) ● 41°28'55"N, 71°17'49"W ±16.4ft ▲ 27ft

08 Nov 2017, 13:03



Section 7: Forty Steps to Memorial Boulevard









Section 7: Forty Steps to Memorial Boulevard



Section 7: Forty Steps to Memorial Boulevard





