

Dudley Avenue Flood Resilience Project March 2022



Dudley Avenue Flood Resilience Project March 2022

<u>STUDY</u> ELEMENTS:

- Analysis existing conditions
- Analysis potential alternatives
- Opinion of Construction Costs



Dudley Avenue Project Area



Dudley Ave residence - April 2016



Dudley Ave residence - August 2021



Dudley Ave residence - March 2018





Elevation Contour Map

Dudley Avenue Drainage Area



Existing Conditions Dudley Avenue Flood Resilience Project

Modeling Existing Conditions – Design Storms & Calibration

Storm	Total	Duration	
Event	Rainfall Depth (in)	(hr)	
	Beptil (ill)		
1-inch	1.00	24	
2-inch	2.00	24	
2-year	3.40	24	
10-year	5.03	24	



Dudley Ave residence - March 2, 2020



Dudley Ave residence - April 14, 2020



Existing Conditions Dudley Avenue Flood Resilience Project

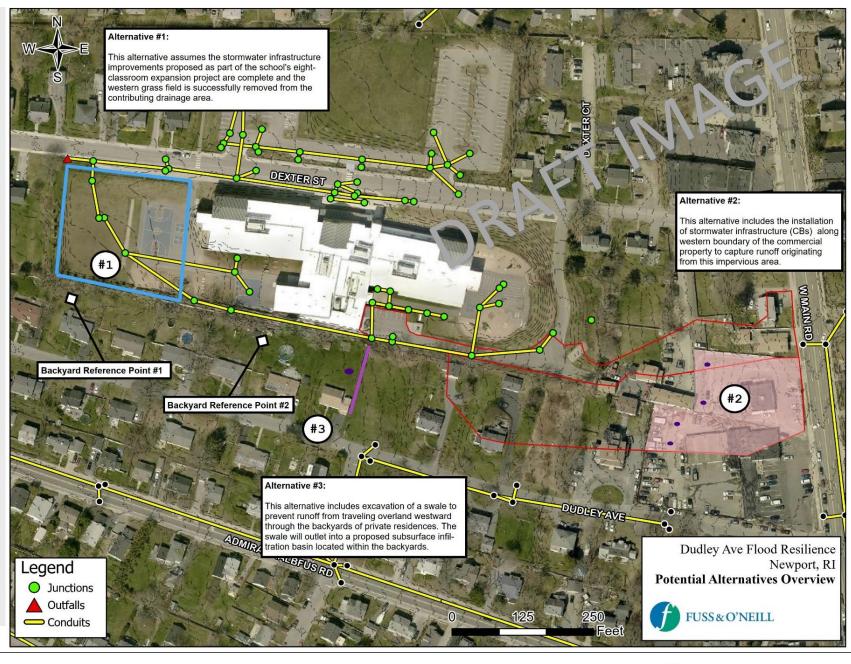
Simulated Existing Conditions - Peak Flooding Depths



Existing Conditions Dudley Avenue Flood Resilience Project



- ALTERNATIVE 1 –
 Proposed School Stormwater Infrastructure
- ALTERNATIVE 2 Stormwater Infrastructure Along West Main Road Properties
- ALTERNATIVE 3 Stormwater Infrastructure on Private Property Along Dudley Ave

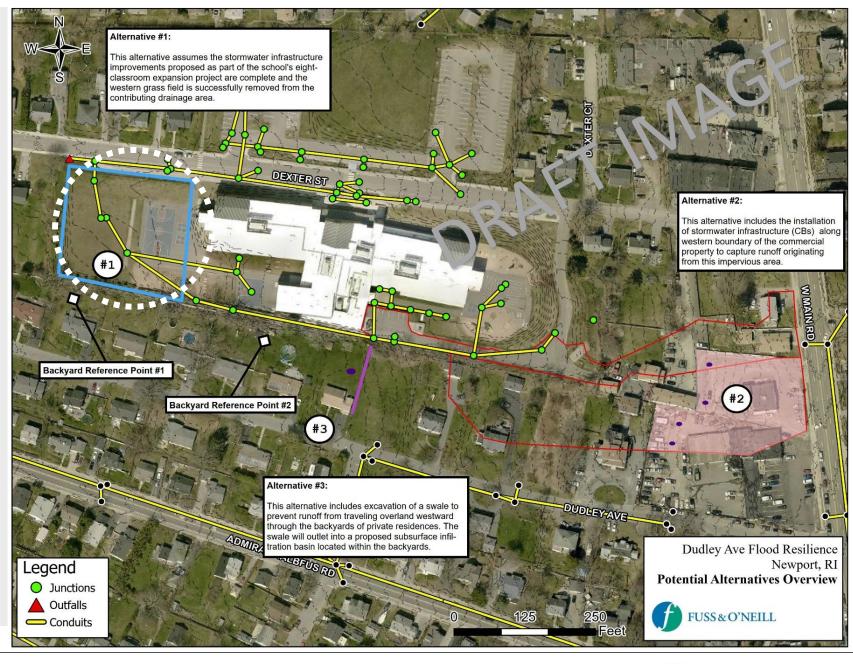


FUSS&O'NEILL

• ALTERNATIVE 1 – Proposed School Stormwater Infrastructure

ALTERNATIVE 2 –
 Stormwater Infrastructure Along West Main Road Properties

ALTERNATIVE 3 –
 Stormwater Infrastructure on Private Property Along Dudley Ave



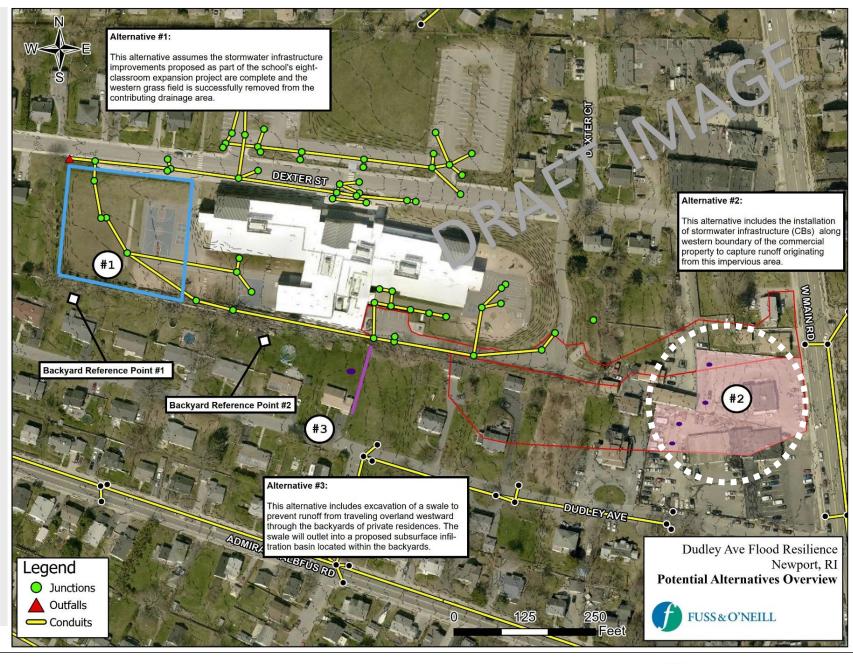


Alternative 1 - Proposed School Stormwater Infrastructure





- ALTERNATIVE 1 –
 Proposed School Stormwater Infrastructure
- ALTERNATIVE 2 Stormwater Infrastructure Along West Main Road Properties
- ALTERNATIVE 3 Stormwater Infrastructure on Private Property Along Dudley Ave



FUSS&O'NEILL

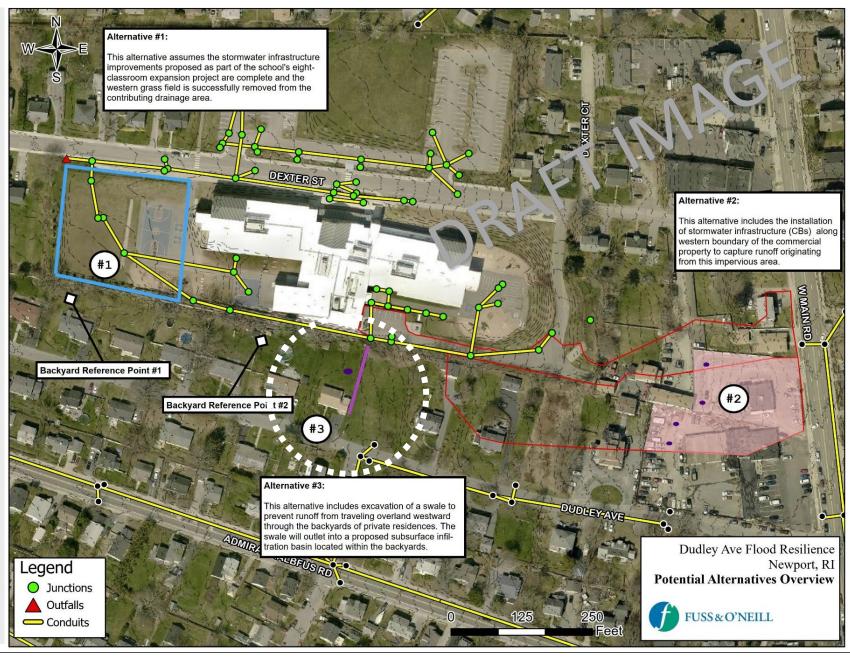
Alternative 2 - Stormwater Infrastructure Along West Main Road Properties





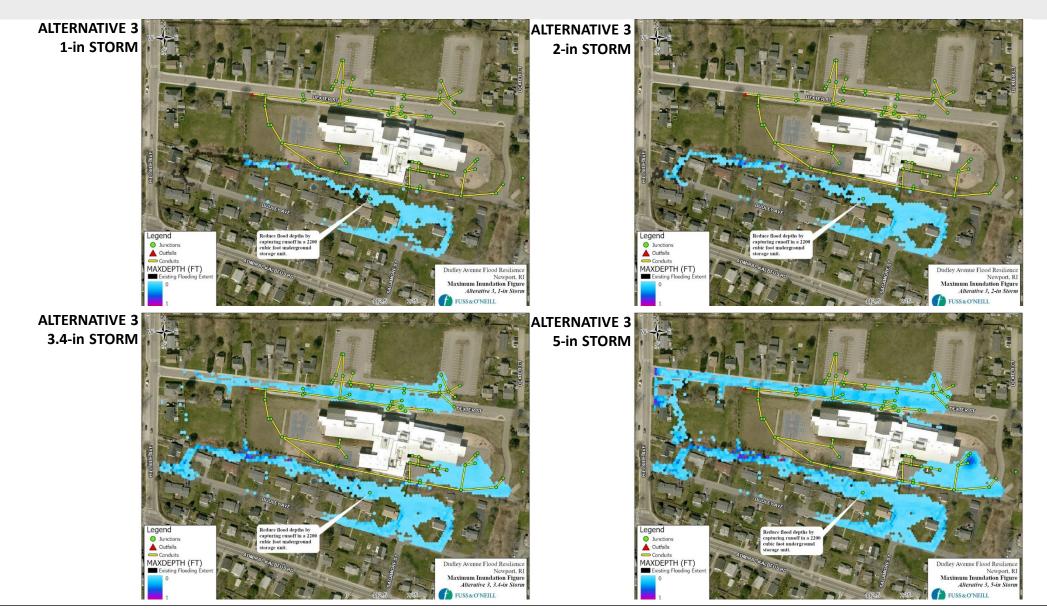
- ALTERNATIVE 1 Proposed School Stormwater Infrastructure
- ALTERNATIVE 2 Stormwater Infrastructure Along West Main Road Properties

• ALTERNATIVE 3 – Stormwater Infrastructure on Private Property Along Dudley Ave (small swale and subsurface infiltration chamber)



FUSS&O'NEILL

Alternative 3 - Stormwater Infrastructure on Private Property Along Dudley Ave





Conclusions

OPINION OF CONSTRUCTION COSTS

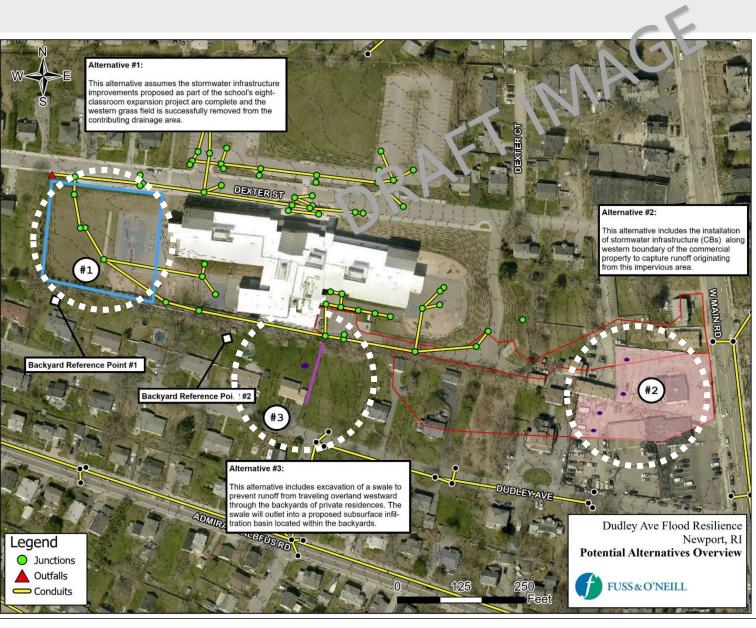
Description	Estimated Cost	-30%	+50%
Alternative #1	Not Calculated	Not Calculated	Not Calculated
Alternative #2	\$240,000	\$160,000	\$350,000
Alternative #3	\$50,000	\$30,000	\$70,000

Causes of Flooding:

NOT RELATED TO SCHOOL DEVELOPMENT CAUSED BY LOW LYING TOPOGRAPHY POOR SOILS DO NOT ALLOW INFILTRATION AND PROMOTE RUNOFF TO LOW AREAS INCREASING STORM EVENTS DUE TO CLIMATE CHANGE

Opportunity for Homeowners:

A COLLECTIVE APPROACH (CITY & HOMEOWNERS) THIS STUDY HAS INFORMED THE CITY ON CAUSES / SOLUTIONS OPPORTUNITY FOR HOMEOWNERS...





A Collective Approach

Opportunity for Homeowners:

A COLLECTIVE APPROACH (CITY & HOMEOWNERS) THIS STUDY HAS INFORMED THE CITY ON CAUSES / SOLUTIONS **OPPORTUNITY FOR HOMEOWNERS...**

Eastern RI Conservation District Green Infrastructure Pilot Project

- PILOT DEMONSTRATION PROJECT: **NEWPORT HOMEOWNERS' GUIDE TO** STORMWATER MANAGEMENT
- \$54,000 FUNDING AVAILABLE
- VOLUNTARY PROGRAM

Express Interest To:

Sara Churgin Eastern RI Conservation District schurgin.ericd@gmail.com (401) 934-0842

