

SITE NAME: NEWPORT SOUTH RI

ADDRESS: 16 OCHRE POINT AVENUE NEWPORT, RI 02840

verizon V



SITE TYPE: ROOFTOP

DATE: 02/11/2021

DRAWN BY: VP

SCALE: N.T.S.

TO SHOW THE ONLY AREAS OF VISIBILITY IT IS MEANT TO SHOW A BROAD REPRESENTATION OF AREAS WHERE THE PROPOSED INSTALLATION MAY BE VISIBLE BASED UPON THE BEST INFORMATION FOR TOPOGRAPHY AND VEGETATION


LOCATIONS AVAILABLE TO DATE.

PAGE 1 OF 12

LOCUS MAP

TAKEN FROM GOOGLE.COM ON 02-05-21







SITE NAME: NEWPORT SOUTH RI

ADDRESS: 16 OCHRE POINT AVENUE NEWPORT, RI 02840



118 FLANDERS ROAD WESTBOROUGH, MA 01581



SITE TYPE: ROOFTOP

DATE: 02/11/2021 REV: 1

DRAWN BY: VP

SCALE: N.T.S.

TO SHOW THE ONLY AREAS OF VISIBILITY IT IS MEANT TO SHOW A BROAD REPRESENTATION OF AREAS WHERE THE PROPOSED INSTALLATION MAY BE VISIBLE BASED UPON THE BEST INFORMATION FOR TOPOGRAPHY AND VEGETATION LOCATIONS AVAILABLE TO DATE.

PAGE 2 OF 12

EXISTING CONDITIONS

LOCATION # 1

DATE OF PHOTO: 02/03/2021



VIEW NORTH FROM OUR LADY OF MERCY CHAPEL

SITE NAME: NEWPORT SOUTH RI

ADDRESS: 16 OCHRE POINT AVENUE

NEWPORT, RI 02840

verizon v

OAD , MA 01581



SITE TYPE: ROOFTOP

DATE: 02/11/2021 RE

DATE: 02/11/2021 REV: 1

DRAWN BY: VP

SCALE: N.T.S.

THIS STUDY DOES NOT CLAIM IN ANY WAY TO SHOW THE ONLY AREAS OF VISIBILITY. IT IS MEANT TO SHOW A BROAD REPRESENTATION OF AREAS WHERE THE PROPOSED INSTALLATION MAY BE VISIBLE BASED UPON THE BEST INFORMATION FOR TOPOGRAPHY AND VEGETATION LOCATIONS A VALIABLE TO DATE.

PAGE 3 OF 12

PROPOSED CONDITIONS

LOCATION # 1

DATE OF PHOTO: 02/03/2021



VIEW NORTH FROM OUR LADY OF MERCY CHAPEL

SITE NAME: NEWPORT SOUTH RI

ADDRESS: 16 OCHRE POINT AVENUE

NEWPORT, RI 02840





SITE TYPE: ROOFTOP IT IS MEANT TO SHOW A BROAD DATE: 02/11/2021 REV: 1 DRAWN BY: VP

SCALE: N.T.S.

TO SHOW THE ONLY AREAS OF VISIBILITY REPRESENTATION OF AREAS WHERE THE PROPOSED INSTALLATION MAY BE VISIBLE BASED UPON THE BEST INFORMATION FOR TOPOGRAPHY AND VEGETATION LOCATIONS AVAILABLE TO DATE.



VIEW NORTHEAST FROM LEROY AVE (EQUIPMENT NOT VISIBLE)

SITE NAME: NEWPORT SOUTH RI

ADDRESS: 16 OCHRE POINT AVENUE NEWPORT, RI 02840

40

verizon^v



SITE TYPE: ROOFTOP

DATE: 02/11/2021 REV: 1

DRAWN BY: VP

SCALE: N.T.S.

THIS STUDY DOES NOT CLAIM IN ANY WAY TO SHOW THE ONLY AREAS OF VISIBILITY. IT IS MEANT TO SHOW A BROAD REPRESENTATION OF AREAS WHERE THE PROPOSED INSTALLATION MAY BE VISIBLE BASED UPON THE BEST INFORMATION FOR TOPOGRAPHY AND VEGETATION LOCATIONS AVAILABLE TO DATE.

PAGE 5 OF 12



VIEW NORTHEAST FROM THE INTERSECTION OF LEROY AVE + OCHRE POINT AVE (EQUIPMENT NOT VISIBLE)

SITE NAME: NEWPORT SOUTH RI

ADDRESS: 16 OCHRE POINT AVENUE

NEWPORT, RI 02840

verizon v

HUDSON Design Group LLC

SITE TYPE: ROOFTOP

DATE: 02/11/2021 RE

DRAWN BY: VP SCALE: N.T.S. THIS STUDY DOES NOT CLAIM IN ANY WAY TO SHOW THE ONLY AREAS OF VISIBILITY. IT IS MEANT TO SHOW A BROAD REPRESENTATION OF AREAS WHERE THE PROPOSED INSTALLATION MAY BE VISIBLE BASED UPON THE BEST INFORMATION FOR TOPOGRAPHY AND VEGETATION LOCATIONS A VALIABLE TO DATE.

PAGE 6 OF 12

EXISTING CONDITIONS

LOCATION # 4

DATE OF PHOTO: 02/03/2021



VIEW EAST FROM OCHRE POINT AVE

SITE NAME: NEWPORT SOUTH RI

ADDRESS: 16 OCHRE POINT AVENUE

NEWPORT, RI 02840





SITE TYPE: ROOFTOP

DATE: 02/11/2021 REV: 1

DRAWN BY: VP

SCALE: N.T.S.

THIS STUDY DOES NOT CLAIM IN ANY WAY TO SHOW THE ONLY AREAS OF VISIBILITY. IT IS MEANT TO SHOW A BROAD REPRESENTATION OF AREAS WHERE THE PROPOSED INSTALLATION MAY BE VISIBLE BASED UPON THE BEST INFORMATION FOR TOPOGRAPHY AND VEGETATION LOCATIONS AVAILABLE TO DATE.

PAGE 7 OF 12

PROPOSED CONDITIONS

LOCATION # 4

DATE OF PHOTO: 02/03/2021



VIEW EAST FROM OCHRE POINT AVE

SITE NAME: NEWPORT SOUTH RI

ADDRESS: 16 OCHRE POINT AVENUE

NEWPORT, RI 02840





SITE TYPE: ROOFTOP

DATE: 02/11/2021 RE


DRAWN BY: VP

SCALE: N.T.S.

REV: 1

THIS STUDY DOES NOT CLAIM IN ANY WAY TO SHOW THE ONLY AREAS OF VISIBILITY. IT IS MEANT TO SHOW A BROAD REPRESENTATION OF AREAS WHERE THE PROPOSED INSTALLATION MAY BE VISIBLE BASED UPON THE BEST INFORMATION FOR TOPOGRAPHY AND VEGETATION LOCATIONS AVAILABLE TO DATE.

PAGE 8 OF 12



VIEW EAST FROM OCHRE POINT AVE

SITE NAME: NEWPORT SOUTH RI

ADDRESS: 16 OCHRE POINT AVENUE

NEWPORT, RI 02840



PREPARED FOR:



DATE: 02/11/2021 RE


DRAWN BY: VP

SCALE: N.T.S.

THIS STUDY DOES NOT CLAIM IN ANY WAY TO SHOW THE ONLY AREAS OF VISIBILITY. IT IS MEANT TO SHOW A BROAD REPRESENTATION OF AREAS WHERE THE PROPOSED INSTALLATION MAY BE VISIBLE BASED UPON THE BEST INFORMATION FOR TOPOGRAPHY AND VEGETATION LOCATIONS A VALIABLE TO DATE.

REV: 1

PAGE 9 OF 12



VIEW EAST FROM OCHRE POINT AVE

SITE NAME: NEWPORT SOUTH RI

ADDRESS: 16 OCHRE POINT AVENUE

NEWPORT, RI 02840



PREPARED FOR:



SITE TYPE: ROOFTOP DATE: 02/11/2021 DRAWN BY: VP

SCALE: N.T.S.

REV: 1

TO SHOW THE ONLY AREAS OF VISIBILITY IT IS MEANT TO SHOW A BROAD REPRESENTATION OF AREAS WHERE THE PROPOSED INSTALLATION MAY BE VISIBLE BASED UPON THE BEST INFORMATION FOR TOPOGRAPHY AND VEGETATION LOCATIONS AVAILABLE TO DATE.

PAGE 10 OF 12



VIEW SOUTH FROM WEBSTER ST (EQUIPMENT NOT VISIBLE)

SITE NAME: NEWPORT SOUTH RI

ADDRESS: 16 OCHRE POINT AVENUE

NEWPORT, RI 02840

verizon v



SITE TYPE: ROOFTOP

DATE: 02/11/2021 RE

DRAWN BY: VP

REV: 1

SCALE: N.T.S.

THIS STUDY DOES NOT CLAIM IN ANY WAY TO SHOW THE ONLY AREAS OF VISIBILITY. IT IS MEANT TO SHOW A BROAD REPRESENTATION OF AREAS WHERE THE PROPOSED INSTALLATION MAY BE VISIBLE BASED UPON THE BEST INFORMATION FOR TOPOGRAPHY AND VEGETATION LOCATIONS AVAILABLE TO DATE.

PAGE 11 OF 12



VIEW SOUTHWEST FROM CLIFF WALK (EQUIPMENT NOT VISIBLE)

SITE NAME: NEWPORT SOUTH RI

ADDRESS: 16 OCHRE POINT AVENUE

NEWPORT, RI 02840

verizon v

HUDSON
Design Group LLC

DATE: 02/11/2021 REV: 1

DRAWN BY: VP

SCALE: N.T.S.

THIS STUDY DOES NOT CLAIM IN ANY WAY TO SHOW THE ONLY AREAS OF VISIBILITY. IT IS MEANT TO SHOW A BROAD REPRESENTATION OF AREAS WHERE THE PROPOSED INSTALLATION MAY BE VISIBLE BASED UPON THE BEST INFORMATION FOR TOPOGRAPHY AND VEGETATION LOCATIONS AVAILABLE TO DATE.

PAGE 12 OF 12